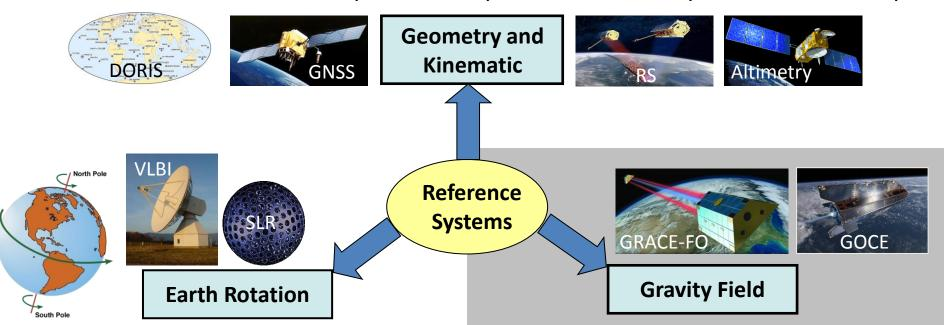
# Essential Gravimetric Variables – Identification and Initial Assessment

#### **Thomas Gruber & Roland Pail**

Institute of Astronomical and Physical Geodesy, Technical University of Munich, Germany



### **Essential Variables**

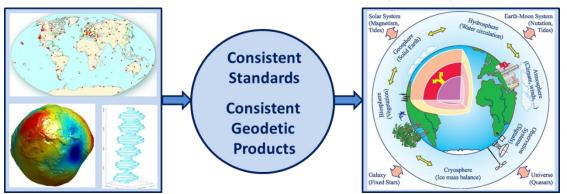
System	Variables		
Global Climate Observing System (GCOS)	Essential Climate Variables (ECV)  "Physical, chemical or biological variable or a group of linked variables that critically contributes to the characterization of Earth's climate."		
Global Ocean Observing System (GOOS)	Essential Ocean Variables (EOV)		
Group on Earth Observations Biodiversity Observation Network (GEO BON)	Essential Biodiversity Variables (EBV)		
Global Geodetic Observing System (GGOS)	Essential Geodetic Variables (EGV)  "Observed variables that are crucial (essential) to characterizing the geodetic properties of the Earth and that are key to sustainable geodetic observations." (R. Gross)		



### **GGOS Bureau of Products and Standards (BPS)**

The BPS supports GGOS in its key goal to obtain consistent products describing the geometry, rotation and gravity field of the Earth.

- Homogenization of IAG standards and products;
- Keep track of the adopted geodetic standards and conventions across IAG components,
- Integration of geometric and gravimetric parameters and to develop new geodetic products, needed for Earth sciences and society.
- Coordinate the Committee on "Essential Geodetic Variables (EGVs)" whose task is apart from others the definition of "Essential Gravimetric Variables (EGrVs)"



after Drewes (2007), IAG Symposia 130



### Links between Essential Variables and EGrVs

	NO DCCTT	CCII E33	Silciai V	ariabics c	IIIG EGIV
Land	Ocean Surface	Ocean Sub-Surface	Atmosphere Surface	Atmosphere Upper-air	Atmosph. Composition
River discharge	Temperature	Temperature	Temperature	Temperature	
Water use	Salinity	Salinity	Wind speed & dir.	Wind speed & dir.	
Ground water	Sea level		Water vapour	Water vapour	
Lakes	Sea state		Pressure		
Soil moisture	Sea ice		Precipitation	Lightning	
Snow cover	Surface Current	Sub-surface current	Surface radiation	Earth radiation	
Glaciers & ice caps	Ocean colour			Cloud properties	Cloud properties
Ice sheets	Carbon dioxide	Carbon dioxide			Carbon dioxide
Permafrost	Ocean acidity	Ocean acidity			
Land cover	Phytoplankton				
FAPAR	Stress	Oxygen			Methane
Leaf area index	Heat flux	Nutrients			Ozone
Biomass		Tracers			Aerosols properties
Soil carbon		Nitrous oxide			Greenhouse gas
Fire disturbance		Carbon isotopes			Precursors
Albedo		Organic carbon			



### **Essential Gravimetric Variables (EGrVs)**

**Geodetic Product Levels = EGrV Levels** 

#### Level 0 EGrVs: Geodetic Standards

- Reference Frames: e.g. Center of Mass
- Gravity Standards



#### Level 1 EGrVs: Observations

- Gravity Potential (Geoid)
- Gravity Acceleration (1<sup>st</sup> derivative radial)
- Deflections of the Vertical (1<sup>st</sup> derivatives horizontal)
- Gravity Gradients (2<sup>nd</sup> derivatives)

#### **Level 2 EGrVs: Geopotential Models**

- Global Models (Mean and Time-variable)
- Global Geoid (Mean and Time-variable)
- Regional Geoid (Mean and Time-variable)



### **Level 3 EGrVs: Application Variables**

- Mass Distribution in Earth System
- Mass Transport in Earth System

#### Contributions to ECV's & EOV's

River discharge Water use
Lakes Soil moisture
Glaciers Ice caps
Permafrost Sea level

Ground water Snow cover Ice sheets Surface currents

Sub-surface currents Pressure



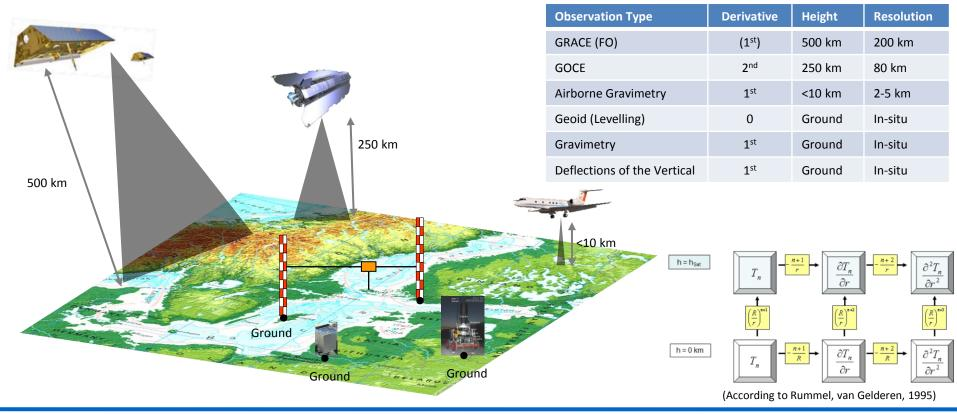
### **Example: L0 EGrV – Geodetic Standards**

**IGFS** – **Central Bureau** is implementing a set of standards related to gravity field observations to secure consistency and to promote their use within the geoscientific community (Geoid Metadata Editor (v0.1.3) and Gravity Metadata Editor (v0.2.6)).

	•			
Section	Geoid	Gravity		
1. Reference Information	Organisation, Contact, Creation Date			
2. Identification	Reference System, Citation, Description, Status, Point of Contact, Spatial Extent Geographic Bounding Box Coordinates			
3. Distribution	Distributor, Order Process, Constraints			
4. Standard and Conventions	GM, a, f, Tide System, Reference Ellipsoid, Standard Density of the Earth	GM, a, f, normal gravity reference ellipsoid, Tide System, EOP's, Tidal Conventions, Station Coordinates and Corrections		
5. Data and Data Quality Information	Data and Data Quality Information; Accuracy, Consistency, Completeness, Data Distribution, Geoid Data, Gravity Data, Position and Height Accuracy	Accuracy, Consistency, Completeness, Data Distribution, Gravity Data, Position and Height Accuracy, Time Period of Content		

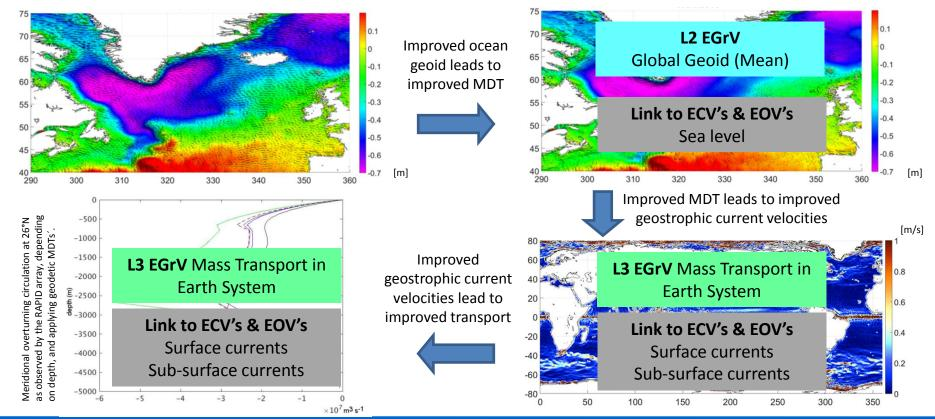
### **Example: L1 EGrV - Observations**

### **Ground based, Airborne and Satellite Observations & Integration Area**



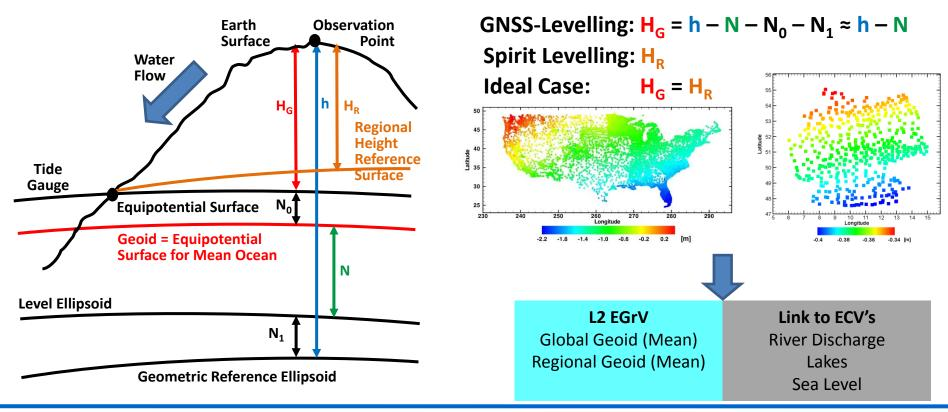
## Example: L2/L3 EGrV – Ocean Geoid (Mean)

Mean Ocean Geoid as Reference Surface for Ocean Circulation – Geodetic MDT



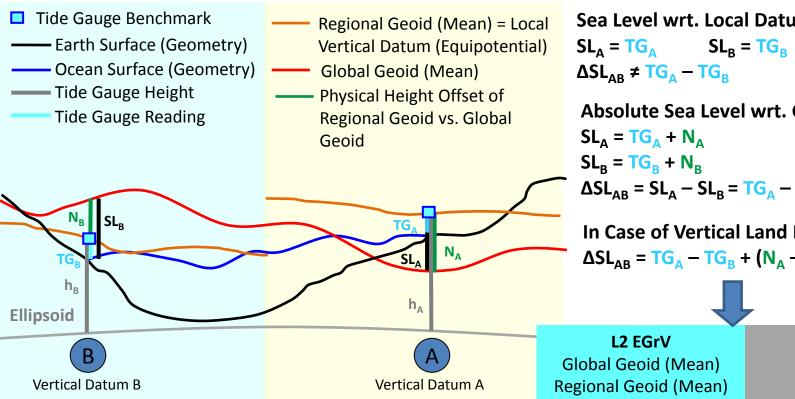
## **Example: L2 EGrV – Regional Geoid (Mean)**

Mean Regional Geoid as Reference Surface for Physical Heights on Land



# Example: L2 EGrV - Global/Regional Geoid (Mean)

#### Mean Geoid as Reference Surface for Absolute Sea Level



Sea Level wrt. Local Datum

$$SL_A = TG_A$$
  $SL_B = TG_B$   
 $\Delta SL_{AB} \neq TG_A - TG_B$ 

Absolute Sea Level wrt. Global Geoid

$$SL_A = TG_A + N_A$$

$$SL_B = TG_B + N_B$$

$$\Delta SL_{AB} = SL_A - SL_B = TG_A - TG_B + (N_A - N_B)$$

In Case of Vertical Land Motion:

$$\Delta SL_{AB} = TG_A - TG_B + (N_A - N_B) + (h_A - h_B)$$

Link to ECV's

Sea Level



## **EGrVs Requirements**

EGrV	Current Resolution, Accuracy	Required Resolution, Accuracy
L0: CoM Gravity Standards (Constants)	? high	1 mm 3-axes high
L1: Land Gravimetry Air & Ship Gravimetry Satellite Gravimetry Geoid (Levelling)	Point Obs., µGal m to km, mGal 100-200km, mGal Point Obs. mm/km, cm/km	Point Obs., µGal m to km, <mgal 100km, <mgal Point Obs., mm/km</mgal </mgal 
L2: Global Models Mean Geoid Global Models TV Geoid Regional Geoid (Mean) Regional Geoid (Time-variable)	8km, cm to dm 200km, 1mo, mm 1-100km, cm to dm	8km, 1cm 100km, 1d-1mo, 1mm 1km, 1cm ?, 1 cm/decade
L3: Mass Distribution (Satellites)  Mass Transport (Satellites)	100km, 50cm EWH 200km, 1mo, 10km <sup>3</sup> (Gt)	100km, 10cm EWH 100km, 1d-1mo, 1Gt



### **Summary and Conclusions**

- ☐ ECVs and EOVs well defined
- EGVs for Geometry, Earth Orientation and Gravimetry → Essential Gravimetric Variables (EGrVs).
- Different Levels of EGrVs are proposed:
  - Level 0: Geodetic (Gravimetric) Standards
  - Level 1: Gravity Observations of different kind with different integration areas.
  - Level 2: Geopotential Models (regional & global)
  - Level 3: Application Variables (mass distribution and mass transport)
- Requirements for EGrVs need to be fixed.

